

# AGROMETEOROLOGICAL UPDATE



#### **REPORTING PERIOD:** 11 – 20 NOVEMBER 2015

11 – 20 NOVEMBER 2013								
ISSUE NO.: 05	SEASON:	2015/16	RELEASED: 25/11/20	15				
	ł	IGHLIGHTS						
Above average rainfall fell in the country during the dekad								
> Vegetatio	n remains in a c	lepreciated sta	te					
> Some far	mers have starte	ed land prepara	ation					
Below av	erage rainfall ex	pected in the r	ext dekad					
Warm to hot temperatures forecasted in most parts								
> Continue	d decline in soil	moisture expe	cted					
> About 14	000 cattle repor	ted to have die	d in the Lowveld so far.					
	Leo	lend		Legend				
		< 0.15 0.15 · 0.25 0.25 · 0.35 0.35 · 0.45 0.45 · 0.55 0.55 · 0.65 0.55 · 0.85 >> 0.85		Difference to LTA <.80% <.60% <.40% <.20% <.20% <.10% Normal > 10% > 20% > 60%				
STATISTICS STATISTICS		missing	$\zeta$	missing				

Image 1: Vegetation Condition Index<br/>image (2<sup>md</sup> Dekad November 2015)Image 2: Vegetation anomaly image (2<sup>md</sup><br/>Dekad November 2015)Image 2: Vegetation anomaly image (2<sup>md</sup>)<br/>Dekad November 2015Image 2: Vegetation anomaly image (2<sup>md</sup>)<br/>Dekad November 2015Image 2: Vegetation anomaly image (2<sup>md</sup>)<br/>Dekad November 2015Image 2: Vegetation

### **MOISTURE AND HEAT STATUS**

#### Rainfall

Slight improvement in recorded rainfall during the second dekad of November (Figure 1), but it still remains much below that of the long-term rainfall and that of last season (2014/15).

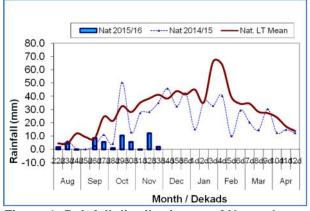
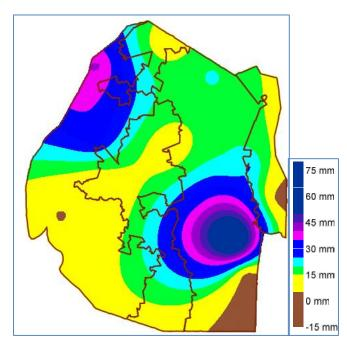


Figure 1: Rainfall distribution as of November 2015



Map 1: Spatial rainfall distribution as of second dekad November 2015

Only a small portion of the Lowveld and extreme north-western parts of the

Highveld received total dekadal rainfall exceeding 30mm (Map 1), otherwise the rest of the country received a total below 20mm.

## Table 1: Rainfall (mm) of 2<sup>nd</sup> dekad November 2015

	HV	MV	LV	LP
2014/15	40	36	26	11
Average	52	35	30	36
2015/16	13	6	17	13
Anomaly	-39	-30	-13	-23

#### **Temperatures**

Warm to hot temperatures were experienced throughout the country as most stations recorded above average temperatures (**Table 2 below**).

#### Table 2: Temperatures (°C) for 2<sup>nd</sup> Dekad November 2015

		2 <sup>nd</sup> dek		
Station	Element	November	Average	Depart
		No		
Mbabane	Max	Record	25.9	NR
	Min	15.6	15.2	0.4
Piggs	Maria	05.4	00.0	0.0
Peak	Max	25.4	26.3	-0.9
	Min	15.5	15.7	-0.2
Ngwempisi	Max	27.4	26.0	1.3
	Min	15.9	14.9	1.0
Matsapha	Max	28.9	26.9	2.0
	Min	18.8	16.0	2.8
Malkerns	Max	27.7	26.0	1.7
	Min	17.8	14.9	2.9
Siteki	Max	28.3	27.1	1.2
	Min	17.8	16.8	1.0
Bigbend	Max	32.4	27.5	4.9
	Min	21.7	17.0	4.7

## **CROP STATUS**

#### Maize Crop Stage and Condition

There are very few observations of maize at the  $3^{rd}$  leaf stages (Picture 1) in the

Compiled and Issued by: Agrometeorological Unit, Swaziland Meteorological Service, Ministry of Tourism and Environmental Affairs. Box 2652, Mbabane, Swaziland. (+268) 2404 8859 / 2404 6274. Fax: 2404 1530 E-mail: dudu@swazimet.gov.sz Highveld. However, most farmers have not ploughed nor planted in most parts of the country.



Picture 1: Maize at 3rd leaf in Maguga area in the Highveld

#### **Other Crops**

No other crops have been planted yet.

#### **Current Farming Activity**

Some farmers in the Highveld have started land preparations, while very few have planted maize. Most croplands are subjected to relentless stress (**Image 3**) hence there are currently no cropping activities.

#### **VEGETATION AND LIVESTOCK.**

Vegetation continues to show a decline (**Image 1**). The poor grazing conditions coupled with deficiency of livestock drinking water has increased the cattle death toll in the country which is currently reported to be amounting to 14 000 (**Times of Swaziland, 16<sup>th</sup> November 2015**).

## WATER SITUATION

Water shortages continue to worsen as most boreholes are now reported to yield no water and major rivers are drying up. Water levels in major dams in the country are reported to have significantly

## decreased 50% - 60%. Outlook for 26 November – 5 December 2015

#### Rainfall

Below average rain is expected to fall in most parts of the country in the outlook period.

#### **Temperature**

Warmer temperatures are expected during the outlook period.

#### **Soil Moisture**

Soil moisture is expected to continue to decline during the outlook period

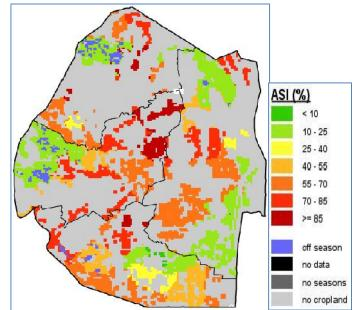


Image 3: Agricultural Stress Index for 2nd Dekad November 2015

Compiled and Issued by: Agrometeorological Unit, Swaziland Meteorological Service, Ministry of Tourism and Environmental Affairs. Box 2652, Mbabane, Swaziland. (+268) 2404 8859 / 2404 6274. Fax: 2404 1530 E-mail: dudu@swazimet.gov.sz

## **CONTRIBUTORS, PARTNERS AND SOURCES OF INFORMATION**

<u>Please Note</u>: This bulletin is issued in support of the efforts by the National Early Warning Office (NEWU) for food Security in the Ministry of Agriculture to provide Swaziland's current agronomic and meteorological developments to users, stakeholders, government authorities and international organizations during the farming season.

The NEWS is currently made-up of a core team of the National Early Warning Unit (NEWU) of Ministry of Agriculture, the Advisory Unit of the National Meteorology Department and the Agricultural Statistics Unit of Central Statistics Office (CSO).